# \*

## Locating Mountains



### Use a map/atlas to label the following mountain ranges in Europe: Pyrenees, Alps, Carpathians, Apennines, Urals, Balkan Mountains.



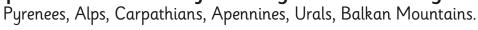


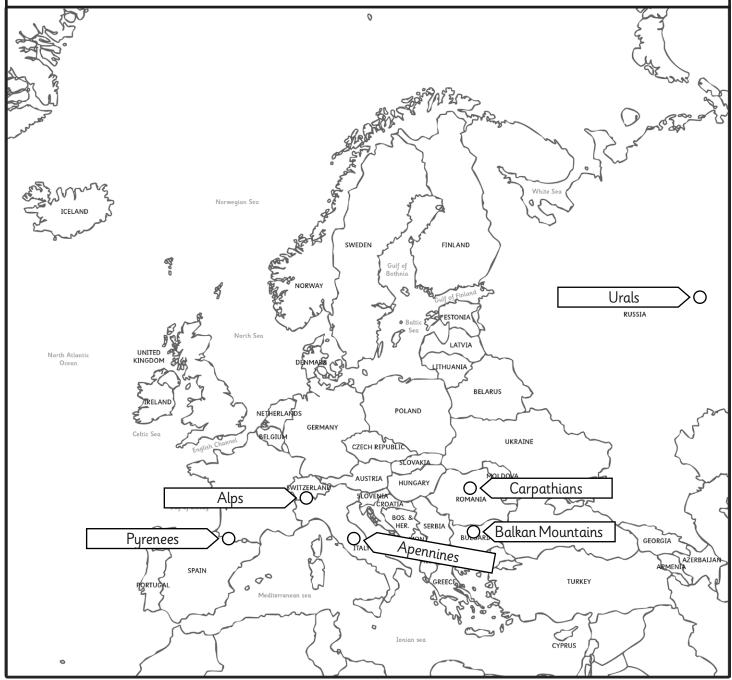


## Locating Mountains Answers



### Use a map/atlas to label the following mountain ranges in Europe: Puraness Alas Carnathians Apanines Urals Balkan Mountains





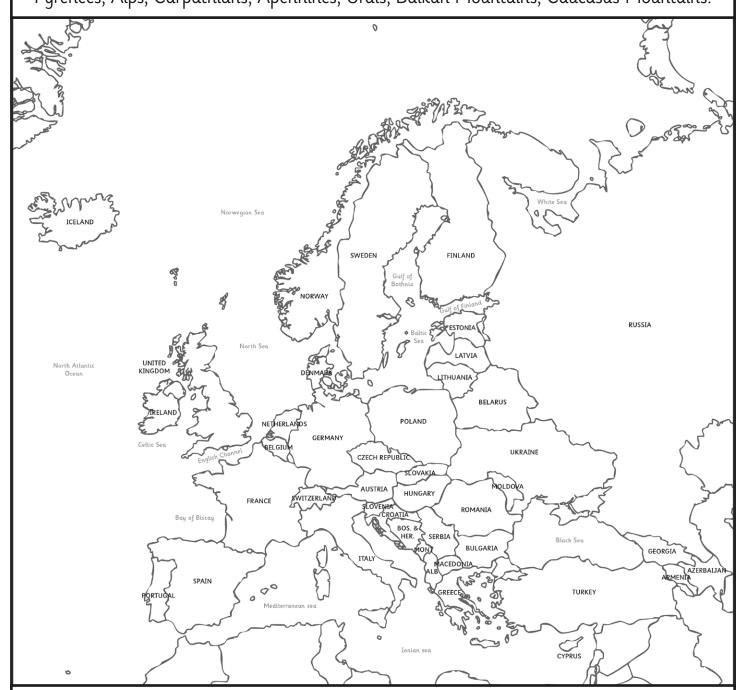




## Locating Mountains



## Use a map/atlas to label the following mountain ranges in Europe: Pyrenees, Alps, Carpathians, Apennines, Urals, Balkan Mountains, Caucasus Mountains.



#### **Extension Task:**



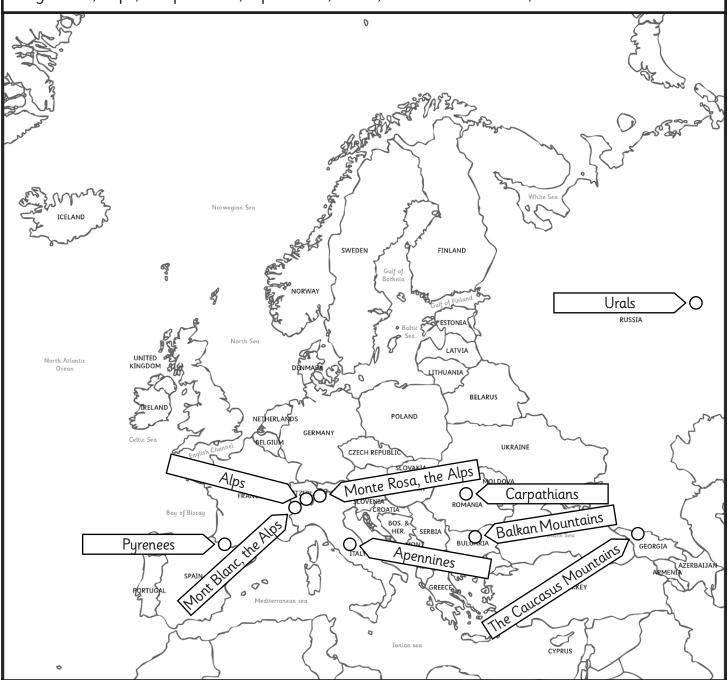


### Locating Mountains Answers



### Use a map/atlas to label the following mountain ranges in Europe:

Pyrenees, Alps, Carpathians, Apennines, Urals, Balkan Mountains, Caucasus Mountains.



### **Extension Task:**



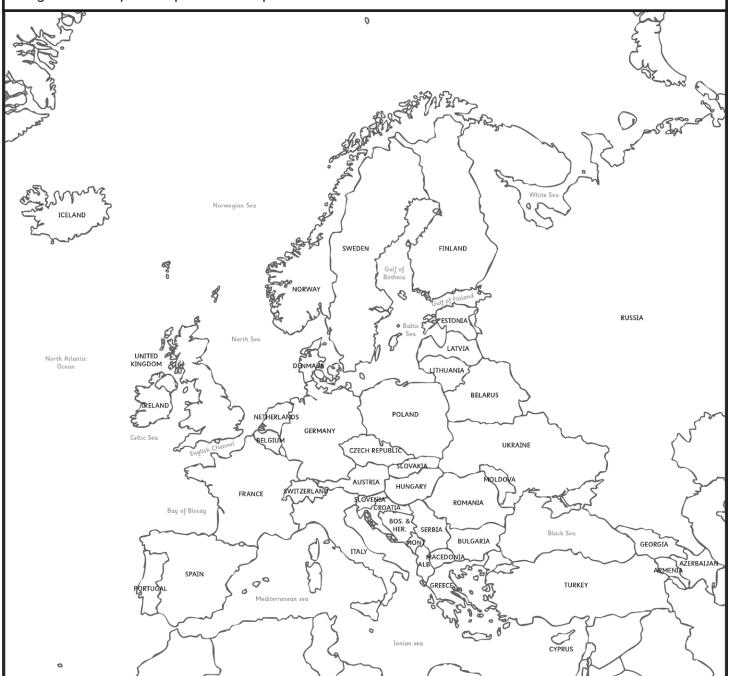


## Locating Mountains



### Use a map/atlas to label the following mountain ranges in Europe:

Pyrenees, Alps, Carpathians, Apennines, Urals, Balkan Mountains, Caucasus Mountains.



#### **Extension Task:**





	1. What	colour d	ire the	mountain	s on y	jour maps	?	
2. How high are the highest peaks in the mountains you labelled in the first part of the task?  Pyrenees Alps Carpathians Apeninnes Urals Balkan Mountains								
3. Rew	rite your	list fron	n quest	ion 2 in a	scend	ing order	:	

**4.** Fill in the table below using a map to get the information.

Mountain Area	Continent	Mountain Name	Height in metres
Andes Mountain		Anconcagua	
	North America		4399
		Mount Everest	
Pyrenees		Pic De Aneto	
Alps			4807
Great Dividing Range	Australasia		2209
		Mount Elbrus	
Ethiopian Highlands			4307



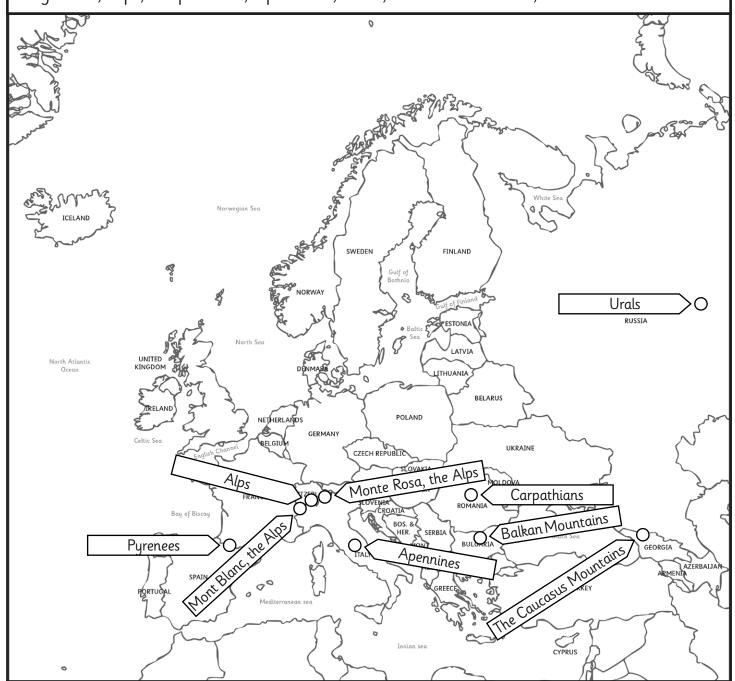


## Locating Mountains Answers



### Use a map/atlas to label the following mountain ranges in Europe:

Pyrenees, Alps, Carpathians, Apennines, Urals, Balkan Mountains, Caucasus Mountains.



#### **Extension Task:**





4	<b>\A/I</b> .			- 1				-
1.	vvnat	colour	are	the	mountains	on	uour	man!
		00000.	<b></b>			0.0	900.	

2. How high are the highest peaks in the mountains you labelled in the first part of the task?

Pyrenees Pic De Aneto 3404m

Alps Mont Blanc 4810m

Carpathians Gerlachovský štít 2655m

Apeninnes Corno Grande 2912m

Urals Mount Narodnaya 1894m

Balkan Mountains \_\_\_\_\_ Musala 2925m

3. Rewrite your list from question 2 in ascending order:

Mount Narodnaya 1894m

Gerlachovský štít 2655m Corno Grande 2912m

Musala 2925m Pic De Aneto 3404m

4. Fill in the table below using a map to get the information.

Mountain Area	Continent	Mountain Name	Height in metres	
Andes Mountain	South America	Anconcagua	6962m	
Rocky Mountains	North America	Mount Massive	4938m	
The Himalayas	Asia	Mount Everest	8850m	
Pyrenees	Europe	Pic De Aneto	3404m	
Alps	Europe	Mont Blanc	4807m	
Great Dividing Range	Australasia	Mount Townsend	2209m	
The Caucasus Mountains	Russia	Mount Elbrus	5642m	
Ethiopian Highlands	Africa	Mount Batu	4307m	

